



Center for Advanced Decision Support for Water and Environmental Systems (CADSWES)

UNIVERSITY OF COLORADO BOULDER

Slots and Output Canvas Enhancements

Presenters: Patrick Lynn, David Neumann and Robynn Balduf

2018 RiverWare User Group Meeting

February 1-2, 2018

Slot Sets - What

A **Slot Set** is a named collection of slots

Examples:

- "Basin Inflows"
- "Lower Valley Demands"
- "Oroklini Lake Mass Balance Slots"

Slot Sets - Why

Niftiness:

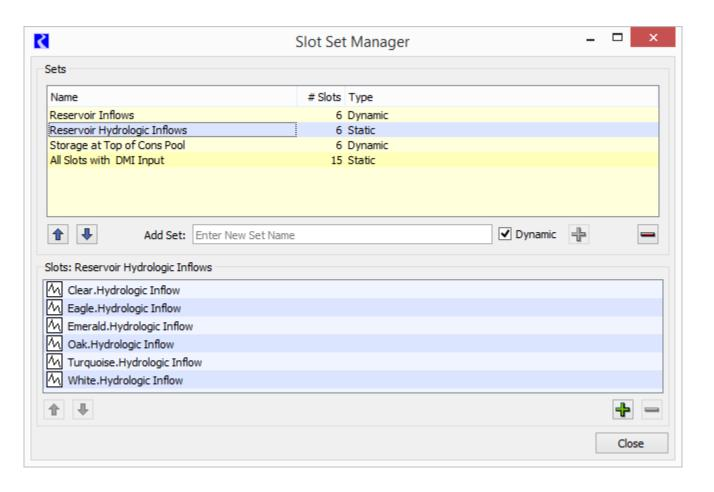
- Effort (specify once, reuse)
- Clarity (names can describe contents)
- Consistency (all uses share definition)
- Adaptability (localized definition, automatic update)
- Readability (compact, readable policy)

Slot Sets - When

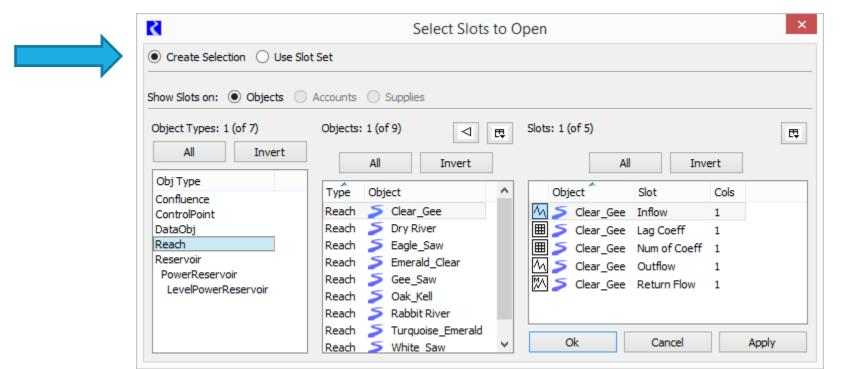
- Anywhere that a slot is selected:
 - Scripts
 - Database DMIs
 - Output devices (plots, model reports, ...)
 - ... (roughly 40 other contexts)
- RPL policy
 - List of Slots = ListSlotSet(STRING set name)
- DMIs (control file, trace directory)

The Slot Set Manager

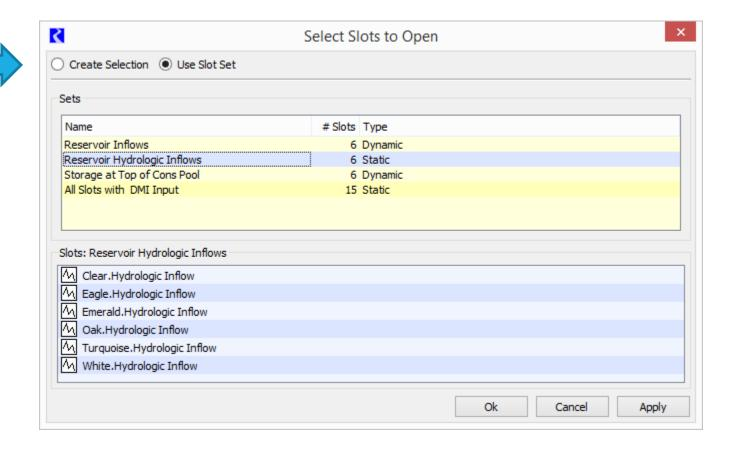
Create, View, and Edit Slot Sets



Traditional Slot Selection

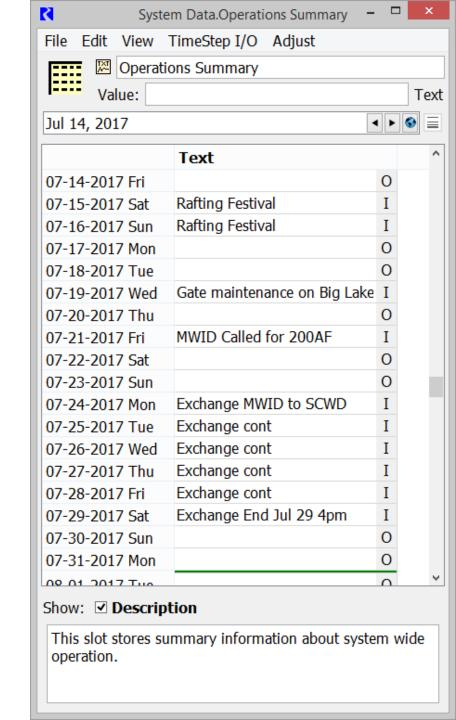


Selecting a Slot Set



Text Series Slots

- Show/edit in slot dialogs or SCT
- Import and export via Excel DMI only
- Many future enhancement ideas:
 - Read/set via Rules
 - Show in plots



Output Canvas: What are they?

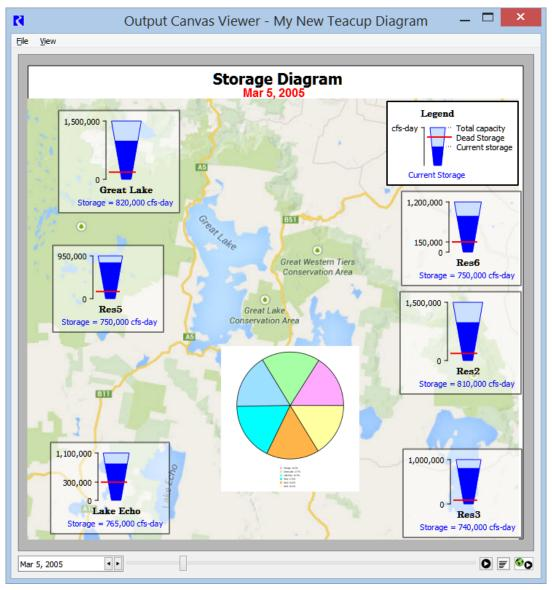


Chart and Output Canvas Enhancements

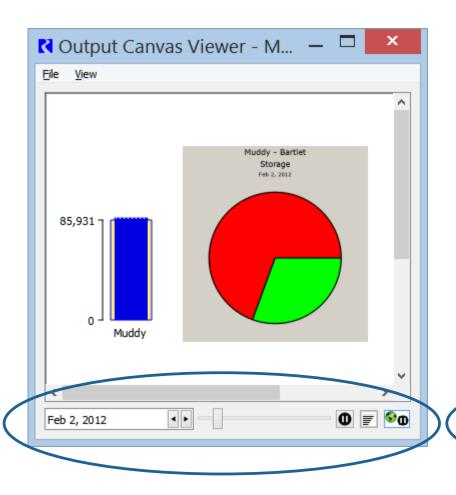
- Hide chart legend
- Change font and font size
- Change bar chart spacing
- Coordinate animation
- Place output canvas items on geospatial and sim workspaces

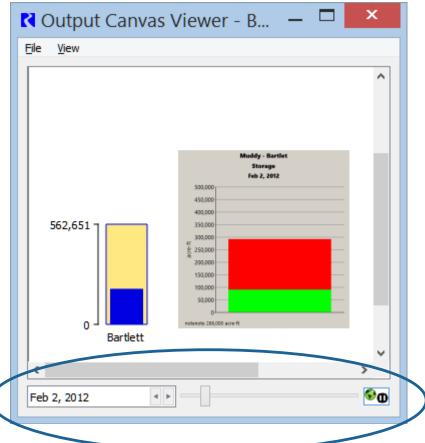
Output Canvas and Charts 7.1

Coordinated Animation









Output Canvas items on the workspace

Charts, teacups, text, flow lines

Output Canvas Configuration - BartlettAndBar Edit View Canvas Preview Add Item: Flow Line Output Canvas Content General Settings: BartlettAndBar ▶ Teacup Group (Volume) **Dry Season** ■ Flow Line Group (Flow) Flow Line: Big River Flats.Inflow 2,651 ▶ Text Group ▶ Chart Group General Settings: BartlettAndBar: Settina Value Name BartlettAndBar Canvas Width Canvas Height 500 Background Color Timestep Jul 12, 2012 Show on Simulation View Yes Show on Geospatial View Yes Lock Positions: Background Images Other Items Jul 12, 2012 Generate... Cancel Apply

on Geospatial and Sim workspaces

